

BoV AGENDA

-BOARD OF VARIANCE

Agenda for the Board of Variance Meeting of the Village of Pemberton to be held

Wednesday, April 4, 2018 at 10:30 AM at 7400 Prospect Street. Report Total **Pages** 1. CALL TO ORDER 2. GENERAL UPDATE 3. MINUTES • Minutes of the December 14, 2017 BoV Meeting 3 (Minutes were approved by emails) 4. 1927 Carpenter (Lot 28, Plan KAP73972, DL 210, LLD) To reduce a portion of the front and exterior side setbacks. 19 Report to BoV 5. 1765 PINEWOOD STREET (Strata Lot 48, Plan KAS 1994, DL 211, LLD) 7 Variance Revision-To reduce a portion of the rear setback. Memo to BoV 6. NEW BUSINESS 7. NEXT MEETING

- 8. ADJOURNMENT



BoV MINUTES

BORD OF VARIANCE MINUTES

Minutes for the Board of Variance of the Village of Pemberton December 14, 2017 at 10:00am at 7400 Prospect Street, Pemberton, B.C.

IN ATTENDANCE: Niki Vankerk

Drew Meredith Al Leblanc

STAFF IN ATTENDENCE: Lisa Pedrini, Senior Planner

Tim Harris, Manager of Operations & Development

Services

Suzanne Bélanger, Operations & Development

Services Coordinator

APPLICANT/PUBLIC: 0

1) CALL TO ORDER

At 10:04 the meeting was called to Order.

2) MINUTES

Moved/Seconded

THAT the minutes of the BoV meeting held July 25, 2017 be approved as circulated.

CARRIED

3) STRATA LOT 48-REAR SETBACKS VARIANCE REQUEST (1765 Pinewood Street)

The Senior Planner gave an overview of the previous application for the same lot and this new application. Many lots in the upper portion of the Plateau neighbourhood are challenged due to rocky, steep and varying topography.

The application is due to a revised design of the project, more specifically, the removal of a rear concrete wall to reduce the massing from the street view. Previously, the exterior area would have been at grade and therefore considered a landscaping feature. The exterior area without a concrete wall therefore becomes a structure and as such is now encroaching within the rear setback.

All surrounding properties were notified of the details of the variance application. No correspondence was received.

DISCUSSION

- The Board questioned the request wondering why a landowner wouldn't work within the constraints of their land. Staff agreed that this is a valid concern however; the Board of Variance is a tool in place to support construction on difficult land.
- A snow management plan was included to keep snow off the strata road right of way.
- The impact to neighbouring properties is considered minimal; no concerns were expressed by neighbouring properties.
- Overall building the deck with posts as opposed to a concrete wall for landscaping reduces the massing significantly.

RESOLUTION

Moved/Second

THAT the Board of Variance approves the request as presented to decrease the setback at the rear to allow the construction of a deck.

CARRIED

4) NEW BUSINESS

New business discussion was moved forward in the agenda due to a member having to declare a conflict of interest.

Staff reminded members that the Board of Variance minutes can be approved by electronic means as long as all members respond confirming their approval of the minutes as presented.

5) 1760 HIGHWAY 99-VARIANCE REQUEST TO VARY THE WATER/SEWER CONNECTION SERVICING REQUIREMENTS

Drew Meredith left the meeting at 10:20am declaring a conflict of interest as he's one of the registered owners of the above noted property.

The Senior Planner gave an overview of the Village subdivision bylaw which requires for all Village properties to be connected to municipal water & sewer services.

The site is zoned for agricultural use and is not in close proximity to Village servicing connections.

It is the Village's intention in the near future to clarify by bylaw amendment that servicing requirements do not apply to land zoned for agricultural use, so similar applications will not have to be seen by the Board of Variance in the future.

DISCUSSION

- Board members inquired if any future municipal services will be considered for this
 area of the Village. The property is in close proximity to Indian Reserve (I.R.) Lands
 which were promised servicing connections in the past.
- Staff mentioned that providing servicing to a handful of properties would be cost prohibitive, and would not consider it unless there was a benefit such as looping potential.
- The property owner would prefer to have municipal services; however a septic field and water well use is current practice on ALR lands.

RESOLUTION

Moved/Second

THAT the Board of Variance approves the request to vary the water/sewer municipal connection requirements contained in Bylaw 677, 2011 to allow a septic field & well water use.

CARRIED

6) NEXT MEETING

TBA

7) ADJOURNMENT

Moved/Second **THAT** the Board of Variance meeting be adjourned. **CARRIED**

At 10:30am the meeting was adjourned.

This is a true and correct copy of a meeting of the BoV of the Village of Pemberton, held December 14, 2017.

Chair			



REPORT TO BOARD OF VARIANCE

Date: April 4, 2018

From: Lisa Pedrini, Village Planner

Subject: 1927 Carpenter – Setback Variance Request

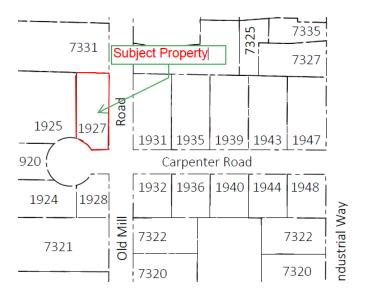
Owners/

Agent: 1142416 BC Ltd. (Jay Robertson)

PURPOSE

This report provides an overview for the Board of Variance of an application submitted by the owner of property located at 1927 Carpenter Road in Pemberton's Industrial Park (Lot 28, Plan KAP73972, DL 210, LLD), requesting a relaxation from the permitted lot line setbacks in Zoning Bylaw No. 466, 2001. A location map depicting the location of the subject property is shown below.

LOCATION MAP

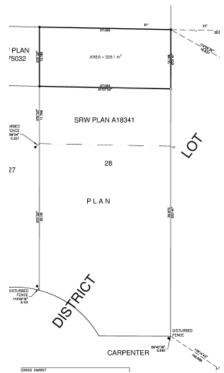


BACKGROUND

Lots on the north side of Carpenter Road are challenged by the requirements of the Provincial Riparian Area Regulations due to an unnamed ditch that flows into Grandmother Slough that cuts through the northern end of these properties.

The owner of the property has applied to the province to reduce the 30 m riparian area setback to 12.88 m, and this request has been granted by the province.

The newly registered plan is shown below.



In addition the subject property (1927 Carpenter) is located on the corner of Carpenter Road and Old Mill Road, so the property owner is also challenged by arc of the cul de sac. Staff recommended that the applicant apply to the Board of Variance as a hardship given the above noted site challenges. (Please see the application as **Appendix A**).

The photos attached as **Appendix B** provide a visual context of the property.

• Exterior Lot Line Setback (east) from 3 m to 1.5 m.

DESCRIPTION

The property lot line setback requirements in the M-1 Zone are outlined in Section 307.3 of Zoning Bylaw No. 466, 2001, as follows:

USE	Front	Rear	Exterior	Interior
	Lot Line	Lot Line	Lot Line	Lot Line
	Setback	Setback	Setback	Setback
Principal Building	7.5m	3m	3m	3m

Given that the property is hampered at the rear by a 12.88 m riparian setback as opposed to the requirement 3 m rear lot line setback, the land owner is requesting the following variances:

Board of Variance 2018-1927 Carpenter April 4, 2018 Page 3 of 4

> Front Lot Line Setback (south) from 7.5 m to 1.5 m. The proposed ground floor foundation setback is mainly depicted at 3 meters except for the south-west corner which is 1.5.m. The second floor balcony also measures 1.5m from the front property line. Overall the request is to reduce the front lot line setback by 5 m.

The proposed variance would decrease a portion of the front set back from 7.5 m to 1.5 m (a difference of 5 m) and the exterior lot line setback from 3.0 m to 1.5 m, (a difference of 1.5 m).

DISCUSSION

A Board of Variance has the ability to vary certain provisions in the Zoning Bylaw whereby they agree that undue hardship would be caused if the variance was not granted. The variance, however, shall not:

- result in inappropriate development of the site;
- adversely affect the natural environment;
- substantially affect the use and enjoyment of adjacent land;
- vary permitted uses and densities under the applicable bylaw; or
- defeat the intent of the bylaw.

Variances to the BC Building Code are not able to be varied.

Staff has reviewed the submission with the Letter of Intent and concurs with the following arguments in favour of hardship.

IMPACT

Staff has reviewed the Letter of Intent and agrees that there appears to be minimal negative impacts if the proposed variance was granted, as the subject property is located on a corner lot, buffered by the location of the access lane and landscaping.

ALTERNATIVE OPTIONS

The Board of Variance in their consideration of the application to vary the lot line setbacks permitted on 1727 Carpenter Road has the following options:

- (i) Approve the variance
- (ii) Approve the variance with certain conditions
- (iii) Reject the variance

The decision of the majority of the membership shall be the decision of the Board. The Secretary (Suzanne Belanger) shall, within seven (7) days of a decision, send by mail or otherwise deliver the written decision of the Board to the applicant, all persons who made representation at the hearing, and the local government Building Inspector. The Secretary shall,

Board of Variance 2018-1927 Carpenter April 4, 2018 Page 4 of 4

within seven (7) days of the decision, enter that decision in the record maintained at the local government office.

Appendices:

Appendix A – Application Package Appendix B – Photos Date: February 26, 2018

From: Jay Robertson, Robertson Architecture

Owner, 1927 Carpenter

To: Village of Pemberton Board of Variance

7400 Prospect St. Pemberton BC

Project Overview

The proposed project for 1927 Carpenter is a mixed use, light industrial and residential building intended for rental use. The main floor consists of four industrial units, three at 1018 sf. and one at 1250 sf. The units are designed to be used by local craftspeople and artisans. These units, being on the smaller side, are intended to be affordable for small businesses and start ups. The second floor consists of four residential units, three at 1060 sf. and one at 1500 sf. These units are intended to provide affordable housing for either the industrial tenants on the main floor or for other workers within the industrial park.

Statement of Hardship

A riparian zone exists at the north end of the property. The riparian zone consists of a ditch which runs east west through the property. There is a 5m setback off of the top of the ditch to the south, within this setback, no building is permitted. The combination of the riparian zone and it's required setbacks result in a 297m2 (29%) in reduction of build-able area within the zoning envelope. (Refer to sheet A001)

1927 Carpenter also fronts onto a cul-de-sac. The radius of the front lot line and the required front yard setback further limits the build-able area on the site

The combination of these two factors make it extremely difficult to locate a building within the existing Zoning Envelope.

Proposed Variance

This variance application requests that the front yard setback (south flanking), currently at 7.5m, to be reduced by 5m, to 1.5m total width This proposed reduction is based on the required 5m setback from the riparian zone. We also request that the side yard setback (east flanking) currently at 3m, be reduced by 1.5m, to 1.5m total width. This request would increase the build-able area on 1927 carpenter by 210.9 m2 and create a much feasible project.

Outcomes

The proposed variance would allow for the construction of a project that maximizes the economic potential of the lot by increasing the available built square-footage. In my opinion, more square footage equals more economic activity in the industrial park.

Thank you	for	vour	time	and	consideration.
IIIalik you	101	your	unic	anu	consideration.

Sincerely,

Jay Robertson Robertson Architecture

ROBERTSON ARCHITECTURE

12-1400 Park St. Pemberton BC V0N 2L1

T 778 321 3358 E jay@robertsonarchitecture.com



Box 100 | 7400 Prospect Street Pemberton BC V0N 2L0 P: 604.894.6135 | F: 604.894.6136 Email: admin@pemberton.ca Website: www.pemberton.ca

BOARD OF VARIANCE APPLICATION

Date of Application	li			VOI	P File Number:			
APPLICANT INFOR	MATION:							
Name: Jame	s Robertson			Postal Add	ress:			
Phone: 778-321-	-3358			. <u>-</u>	12-1400 Park S	t. Pembe	rton BC	
Fax:				. <u>-</u>	V0N 2L1			
Cel:				Email:	jay@robertson	architectu	ıre.com	
REGISTERED OWN	ER INFORMA	TION:						
Name: 11424	16 BC LTD Di	r. James	Robertso	n Postal Add	ress:			
Phone: 778-3	21-3358			. <u>-</u>	12-1400 Park S	St. Pembe	erton BC	
Fax:				<u> </u>	V0N 2L1			
Cel:				Email:	jay@robertso	onarchited	ture.com	<u> </u>
PROPERTY INFOR	MATION:				LOT 28 DISTI	RICT I O	Γ 210 I II	LOOFT
Civic Address:			Legal De	escription:	DISTRICT PL			
1927 Carpente	r Road		Zoning [Designation:	M1 INDUS	TRIAL		
Pemberton BC	V0N 2L0		Section	in Bylaw to b	oe varied:			
			311.3	MINIMUM BU	JILDING SETBA	ACKS		
DESCRIPTION OF \	ADIANCE DE							
DECORM HOR OF	ARIANCE RE	QUESTE	D:					
PROPOSED RE				ST FLANKING	G SETBACKS			
				ST FLANKING	G SETBACKS			
				ST FLANKING	G SETBACKS			
	DUCTION OF			ST FLANKING	G SETBACKS			
PROPOSED RE	DUCTION OF			Site Plan		x Yes	□No	□ N/A
PROPOSED RE	DUCTION OF	SOUTH		Site Plan	thin Agricultural	x Yes ☐ Yes	□ No □ No	□ N/A □ N/A
PROPOSED RE APPLICATION CHE Certificate of Title	CKLIST:	SOUTH		Site Plan Property Wi Land Reser Property Su	thin Agricultural ve bject to		_	
APPLICATION CHE Certificate of Title Application Fee	CKLIST: Yes Yes Yes	SOUTH	AND EAS	Site Plan Property Wi Land Reser Property Su	thin Agricultural ve bject to ea Regulations jacent to	☐ Yes	— ☑ No	□ N/A
APPLICATION CHE Certificate of Title Application Fee Authorization Form Rationale for Variance	CKLIST: Yes Yes Yes Yes XYes	SOUTH No No	AND EAS	Site Plan Property Wi Land Reser Property Su Riparian Are Property Ad Residential	thin Agricultural ve bject to ea Regulations jacent to Properties	☐ Yes ☐ Yes ☐ Yes	No □ No □ XNo	N/AN/AN/A
APPLICATION CHE Certificate of Title Application Fee Authorization Form Rationale for Variance I, James	CKLIST: Yes Yes Yes Yes XYes Res Res Robertson	No No	AND EAS	Site Plan Property Wi Land Reserv Property Su Riparian Are Property Ad Residential	thin Agricultural ve bject to ea Regulations jacent to Properties the purposes of	☐ Yes ☐ Yes ☐ Yes ☐ Yes f this app	No No No XNo	□ N/A □ N/A □ N/A any
APPLICATION CHE Certificate of Title Application Fee Authorization Form Rationale for Variance	CKLIST: Yes Yes Yes Yes XYes Res Res Robertson	No No	AND EAS	Site Plan Property Wi Land Reserv Property Su Riparian Are Property Ad Residential	thin Agricultural ve bject to ea Regulations jacent to Properties the purposes of	☐ Yes ☐ Yes ☐ Yes ☐ Yes f this app	No No No XNo	□ N/A □ N/A □ N/A any
APPLICATION CHE Certificate of Title Application Fee Authorization Form Rationale for Variance I, James	CKLIST: Yes Yes Yes Yes XYes Res Res Robertson	No No	AND EAS	Site Plan Property Wi Land Reserv Property Su Riparian Are Property Ad Residential	thin Agricultural ve bject to ea Regulations jacent to Properties the purposes of	☐ Yes ☐ Yes ☐ Yes ☐ Yes f this app	No No No XNo	□ N/A □ N/A □ N/A any
APPLICATION CHE Certificate of Title Application Fee Authorization Form Rationale for Variance I, James	CKLIST: Yes Yes Yes Yes XYes Res Res Robertson	SOUTH No No No No	AND EAS	Site Plan Property Wi Land Reser Property Su Riparian Are Property Ad Residential by allow for	thin Agricultural ve bject to ea Regulations jacent to Properties the purposes of e proposed varia	☐ Yes ☐ Yes ☐ Yes ☐ Yes f this app	No No No XNo	□ N/A □ N/A □ N/A any

TITLE SEARCH PRINT

2018-02-21, 15:18:29

File Reference:

Declared Value \$265000

Requestor: Jessica Vanderhoeven

CURRENT INFORMATION ONLY - NO CANCELLED INFORMATION SHOWN

Land Title District

KAMLOOPS

Land Title Office

KAMLOOPS

Title Number

CA6485024

From Title Number

CA5394473

Application Received

2017-12-01

Application Entered

2018-02-16

Registered Owner in Fee SimpleRegistered Owner/Mailing Address:

1142416 B.C. LTD., INC.NO. BC1142416

12 1400 PARK ST. PEMBERTON, BC

VON 2L1

Taxation Authority

North Shore - Squamish Valley Assessment Area

Pemberton, Village of

Pemberton Valley Dyking District

Description of Land

Parcel Identifier:

025-737-589

Legal Description:

LOT 28 DISTRICT LOT 210 LILLOOET DISTRICT PLAN KAP73972

Legal Notations

NONE

Charges, Liens and Interests

Nature:

STATUTORY RIGHT OF WAY

Registration Number:

W36516

Registration Date and Time:

1984-06-29 10:12

Registered Owner:

PEMBERTON VALLEY DYKING DISTRICT

Remarks: INTER ALIA

PART SHOWN ON PLAN A18341 WITH

ANCILLARY RIGHTS OVER THE REMAINDER

(SEE ALSO CROWN GRANT KD41846)

CANCELLED AS TO ALL EXCEPT PART IN PLAN EPP79436,

BY CA6580165

Title Number: CA6485024 TITLE SEARCH PRINT Page 1 of 2

TITLE SEARCH PRINT

2018-02-21, 15:18:29

Requestor: Jessica Vanderhoeven

File Reference:

Declared Value \$265000

Nature:

Registration Number:

Registration Date and Time:

Registered Owner:

UNDERSURFACE RIGHTS

KD41847

1990-05-15 12:28

HER MAJESTY THE QUEEN IN RIGHT OF THE PROVINCE OF BRITISH

COLUMBIA

Remarks: INTER ALIA

DD KD41846

SECTION 47, LAND ACT

Nature:

Registration Number:

Registration Date and Time:

Registered Owner:

COVENANT

KV102058

2003-08-27 14:32

THE CROWN IN RIGHT OF BRITISH COLUMBIA

AS REPRESENTED BY MINISTRY OF WATER LAND AND AIR

PROTECTION

AS TO AN UNDIVIDED 1/2 INTEREST

Registered Owner: VILLAGE OF PEMBERTON

AS TO AN UNDIVIDED 1/2 INTEREST

Remarks: INTER ALIA

MODIFIED BY CA4950056 MODIFIED BY CA6142151 MODIFIED BY CA6488234

Duplicate Indefeasible Title

NONE OUTSTANDING

Transfers

NONE

Pending Applications

Title Number: CA6485024

NONE

Page 2 of 2

	Door	Schedule															
		No	ominal Size								Door Fra	me		Openings	Door	Data	
	Mark	Width	Height	Thickness	Door Operation	Slab Style	Side Lights	L Sidelt Wid	R Sidelt Wid	Glaz. Style	Jamb Thick	Jamb Depth HW Set	RO Width	RO Height	Mfr	Model No.	Comments
)-		14'0"	16'0"		" Overhead	Solid		N/A	N/A N		3/4"	8" DHW-#	14'1 1/2"	16'0 3/4"			
)-		14'0"	16'0"	1 3/4	" Overhead	Solid		N/A	N/A N		3/4"	8" DHW-#	14'1 1/2"	16'0 3/4"			
)-		14'0"	16'0"		" Overhead	Solid		N/A	N/A N		3/4"	8" DHW-#	14'1 1/2"	16'0 3/4"			
)-	-	14'0"	16'0"		" Overhead	Solid		N/A	N/A N		3/4"	8" DHW-#	14'1 1/2"	16'0 3/4"			
)-		3'0"	6'8"		" Swing Simple	Solid	*	0"	4'6" N		3/4"	8" DHW-#	7'9 1/2"	6'8 3/4"			
)-		3'0"	6'8"	1 3/4	" Swing Simple	Solid	*	0"	4'6" N	lone	3/4"	8" DHW-#	7'9 1/2"	6'8 3/4"			
)_	-	3'0"	6'8"		" Swing Simple	Solid	*	0"	4'6" N		3/4"	8" DHW-#	7'9 1/2"	6'8 3/4"			
)_		3'0"	6'8"	1 3/4	" Swing Simple	Solid	*	0"	4'6" N	lone	3/4"	8" DHW-#	7'9 1/2"	6'8 3/4"			
-	-	3'0"	6'8"	1 3/4	" Swing Simple	Solid	*	0"	4'3" N	lone	3/4"	8" DHW-#	7'6 1/2"	6'8 3/4"			
)_	110	3'0"	6'8"	1 3/4	" Swing Simple	Solid		N/A	N/A N		3/4"	8" DHW-#	3'1 1/2"	6'8 3/4"			
)_		3'0"	6'8"	1 3/4	" Swing Simple	Solid		N/A	N/A N		3/4"	8"	3'1 1/2"	6'8 3/4"			
)_		3'0"	6'8"		" Swing Simple	Solid		N/A	N/A N		3/4"	8"	3'1 1/2"	6'8 3/4"			
)_	-	3'0"	6'8"	1 3/4	" Swing Simple	Solid		N/A	N/A N	lone	3/4"	8"	3'1 1/2"	6'8 3/4"			
-		3'0"	6'8"	1 3/4	" Swing Simple	Solid		N/A	N/A N		3/4"	8"	3'1 1/2"	6'8 3/4"			
)_		3'0"	6'8"	1 3/4	" Swing Simple	Solid		N/A	N/A N	lone	3/4"	8"	3'1 1/2"	6'8 3/4"			
)-	301	3'0"	6'8"	1 3/4	" Swing Simple	Solid		N/A	N/A N	lone	3/4"	8"	3'1 1/2"	6'8 3/4"			
)-	302	3'0"	6'8"	1 3/4	" Swing Simple	Solid		N/A	N/A N	lone	3/4"	8"	3'1 1/2"	6'8 3/4"			
)-	303	3'0"	6'8"	1 3/4	" Swing Simple	Solid		N/A	N/A N	lone	3/4"	8"	3'1 1/2"	6'8 3/4"			

Windo	w Schedule									
	Nominal Size				Openings	Window Data				
Mark	O.A. Width	O.A. Height	Sash Operation	Top Shape	RO Height	Mfr	Model No.	Accessories	Comments	
W- 100	7'6"	4'0"	Custom	Square	4'0"					
W- 101	7'6"	4'0"	Custom	Square	4'0"					
W- 102	7'6"	4'0"	Custom	Square	4'0"					
W- 103	7'6"	4'0"	Custom	Square	4'0"					
W- 104	7'6"	4'0"	Custom	Square	4'0"					
W- 200	7'6"	4'0"	Custom	Square	4'0"					
W- 201	7'6"	4'0"	Custom	Square	4'0"					
W- 202	7'6"	4'0"	Custom	Square	4'0"					
W- 203	7'6"	4'0"	Custom	Square	4'0"					
W- 204	7'6"	4'0"	Custom	Square	4'0"					
W- 300	7'6"	4'0"	Custom	Square	4'0"					
W- 301	7'6"	4'0"	Custom	Square	4'0"					
W- 302	7'6"	4'0"	Custom	Square	4'0"					
W- 303	7'6"	4'0"	Custom	Square	4'0"					
W- 304	7'6"	4'0"	Custom	Square	4'0"					
W- 305	7'6"		Custom	Square	4'0"					
W- 306	7'6"	4'0"	Custom	Square	4'0"					
W- 307	7'6"		Custom	Square	4'0"					
W- 308	7'6"	4'0"	Custom	Square	4'0"					
W- 309	7'6"	4'0"	Custom	Square	4'0"					
W- 311	4'0"		Casement	Square	2'6"				Egress Window	
W- 312	4'0"		Casement	Square	2'6"				Egress Window	
W- 313	4'0"		Casement	Square	2'6"				Egress Window	
W- 314	4'0"		Casement	Square	2'6"				Egress Window	
W- 315	4'0"		Casement	Square	2'6"				Egress Window	
W- 316	4'0"	2'6"	Casement	Square	2'6"				Egress Window	
W- 317	4'0"	2'6"	Casement	Square	2'6"				Egress Window	
W- 318	4'0"	2'6"	Casement	Square	2'6"				Egress Window	

1927 CARPENTER

PROJECT DATA

Project Name 1927 Carpenter Civic Address 1927 Carpenter St. Pemberton BC V0N 2L1 Legal Address Lot 28 District Lot 210 Lillooet District Plan PID 025737589 M1-Industrial Zoning Group F Division 2 / Group C Occupancy Proposed Use Light Industrial / Residential 1640 m2 Site Area **Building Footprint** 476.22 m2

Proposed Site Coverage 29% Allowable Sire Coverage 50% Main Floor Area 447.23 m2 179.30 m2 Mezzanine Area Upper floor Area 447.23 m2 Total Floor Area 1073.7 m2 Number of Stories 10.5m **Building Height Building Frontage** 52.1m

PARKING (LOCAL PARKING BYLAW)

Use	Area	Number of Space
Dwelling Unit	4 units (1.75 spaces/unit)	07
Manufacturing	547 m2 (93m2per space)	06
Total Required		13
Total Proposed		13

DRAWING LIST

DICATTING LIST	
A 000	General Information
A001	Diagrams
A 002	Site Plan
A 100	Plan-Main
A 101	Plan-Mezzanine
A 102	Plan-Upper
A 103	Plan-Roof
A 200	Elevations
A201	Elevations

ABBREVIATIONS

CMU	Concrete Masonry Unit
CONC	Concrete
СТ	Ceramic Tile
СР	Carpet
C/W	Complete With
DG	Design Grade
DIA	Diameter
EG	Existing Grade
ELEC	Electrical
EX	Existing
GWB	Gypsum Wall Board
Mech	Mechanical
MIN	Minimum
N/A	Not Applicable
ос	On Center
RF	Resilient Flooring
SIM	Similar
TYP	Typical
14/5	144

GENERAL NOTES

- 1. Do not scale drawings. Larger scale drawings take precedence over smaller scale drawings.
- 2. All sub-contractors shall exercise proper precaution to verify dimensions shown on the drawings before laying out their work and be responsible for any error resulting from their failure to exercise such precautuion. all changes to the work not in conformance with the drawings to be approved by the consultants prior to the execution of the work.
- 3. Interior dimensions are taken to the centre line of walls.
- 4. All deviations from these drawings to be approved by the architect. The general contractor is to maintain an aditional set of drawings for notation on site indicating all changes from the approved b.p. set for use by consultants in preparation of 'record drawings' as required. The general contractor is to keep a written record of all changes, notify the architect immediately of any proposed changes in the work, and do not proceed with changes until approved. On completion of the work, return approved building permit drawings together with mark-up site set to architect, clearly noting any additional information to fully describe building as-built.
- 5. Shop drawings for all seismic restraint of building components and fire-rated sealants to be prepared by an engineer in the province of BC and submitted to the architect prior to manufacture. Follow up on field review by the signing engineer is mandatory with letters and/or field reports to confirm
- 6. Make good all existing construction and finishes affected by new work.
- 7. Work to comply with current edition of the British Columbia Building Code (BCBC).

CONSULTANTS

Architectural Robertson Architecture Suite 12- 1400 Park St.

Pemberton BC V0N 2L1
T. 778.321.3358
jay@robertsonarchitecture.com
www.robertsonarchitecture.com

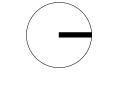
Structural

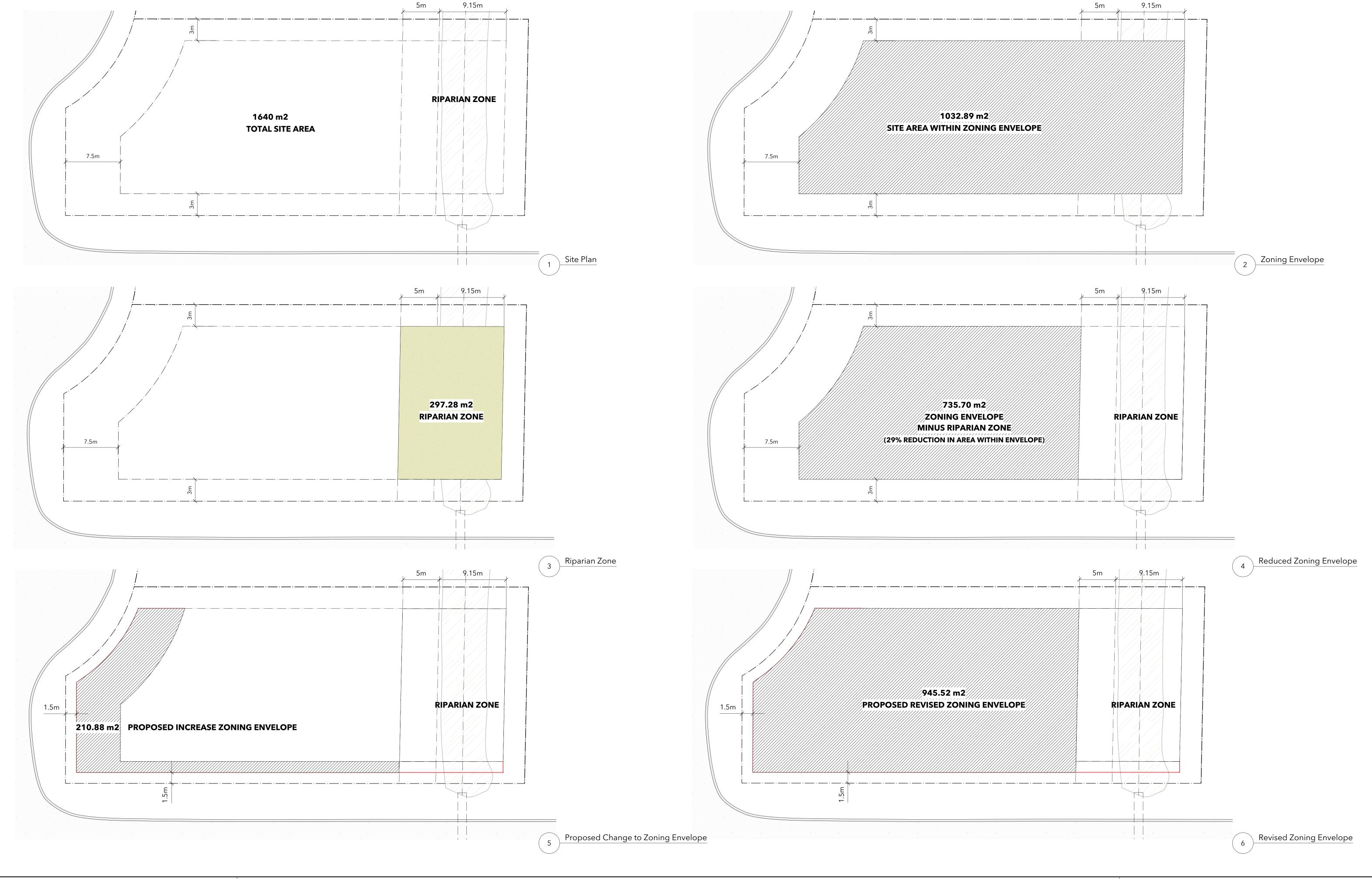
Mechanical

Electrical

Copyright of this drawing and design is reserved by James Robertson Architect. This drawing and all associated documents are an instrument of service by the Architect. This drawing and the information contained therein may not be reproduced in whole or in part without prior written permission of the architect. This drawing is not to be used for construction until issued for that purpose by the architect. Prior to commencement of the work the contractor shall verify all dimensions, datums, and levels and shall bring any discrepancies between this drawing and the full contract documents or site conditions to the attention of the architect for clarification.

ROBERTSON ARCHITECTURE





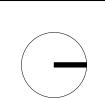
ROBERTSON ARCHITECTURE

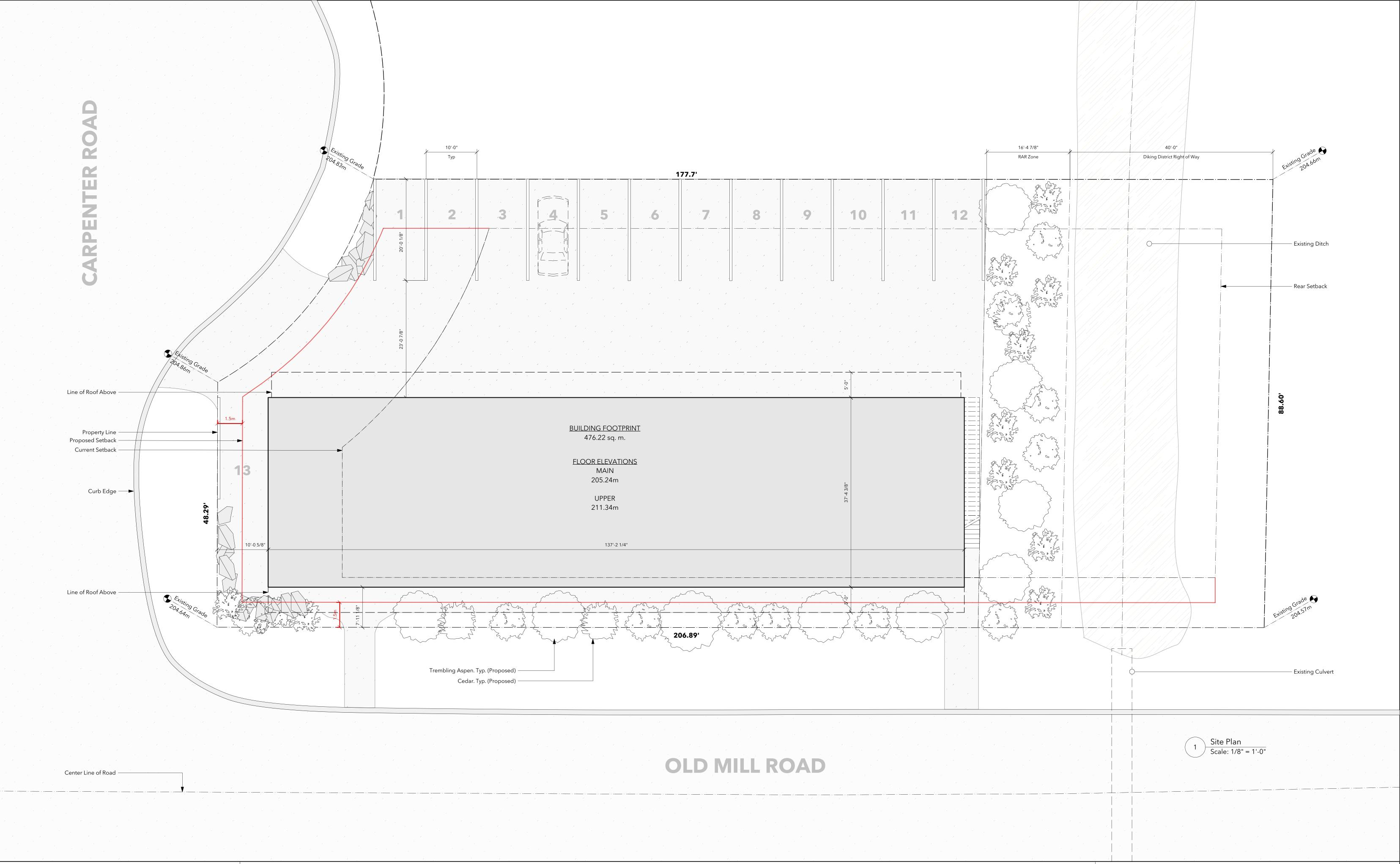
12-1400 Park St.
Pemberton BC Canada V0N 2L1
778.321.3358
jay@robertsonarchitecture.com

ISSUE	DATE	ISSUE
A	18-2-3	Preliminary Zoning/BP Review
В	18-2-8	Proposed Setback Reduction
С	18-2-27	Issued for Variance Application

CARPENTER 1027 Companyor

1927 Carpenter Pemberton, BC **Diagrams**





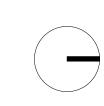
ROBERTSON ARCHITECTURE

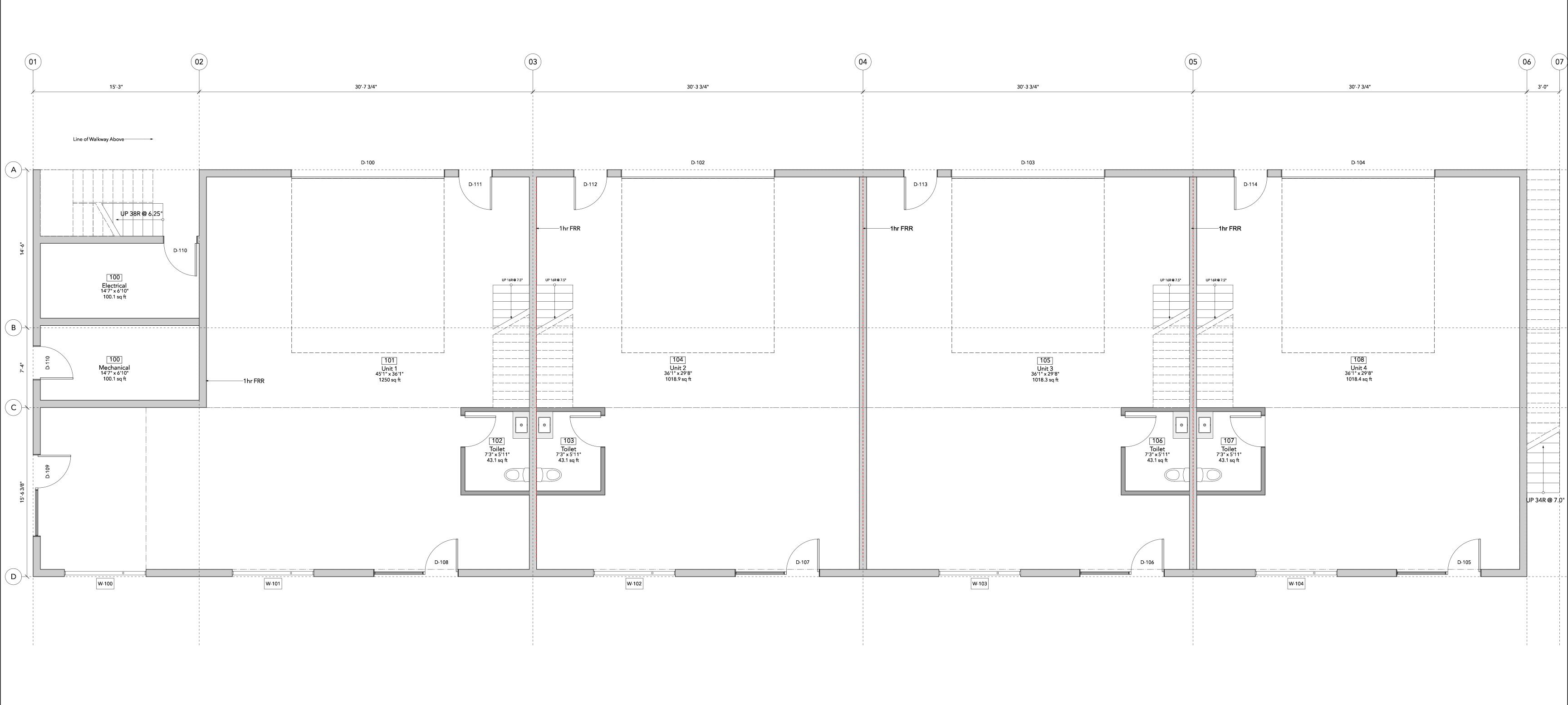
12-1400 Park St.
Pemberton BC Canada V0N 2L1
778.321.3358
jay@robertsonarchitecture.com

ISSUE	DATE	ISSUE
Α	18-2-3	Preliminary Zoning/BP Review
В	18-2-8	Proposed Setback Reduction
С	18-2-27	Issued for Variance Application

CARPENTER

1927 Carpenter Pemberton, BC **Site Plan**





ROBERTSON ARCHITECTURE

12-1400 Park St.
Pemberton BC Canada V0N 2L1
778.321.3358
jay@robertsonarchitecture.com

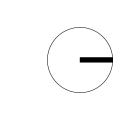
ISSUE	DATE	ISSUE
Α	18-2-3	Preliminary Zoning/BP Review
В	18-2-8	Proposed Setback Reduction
С	18-2-27	Issued for Variance Application

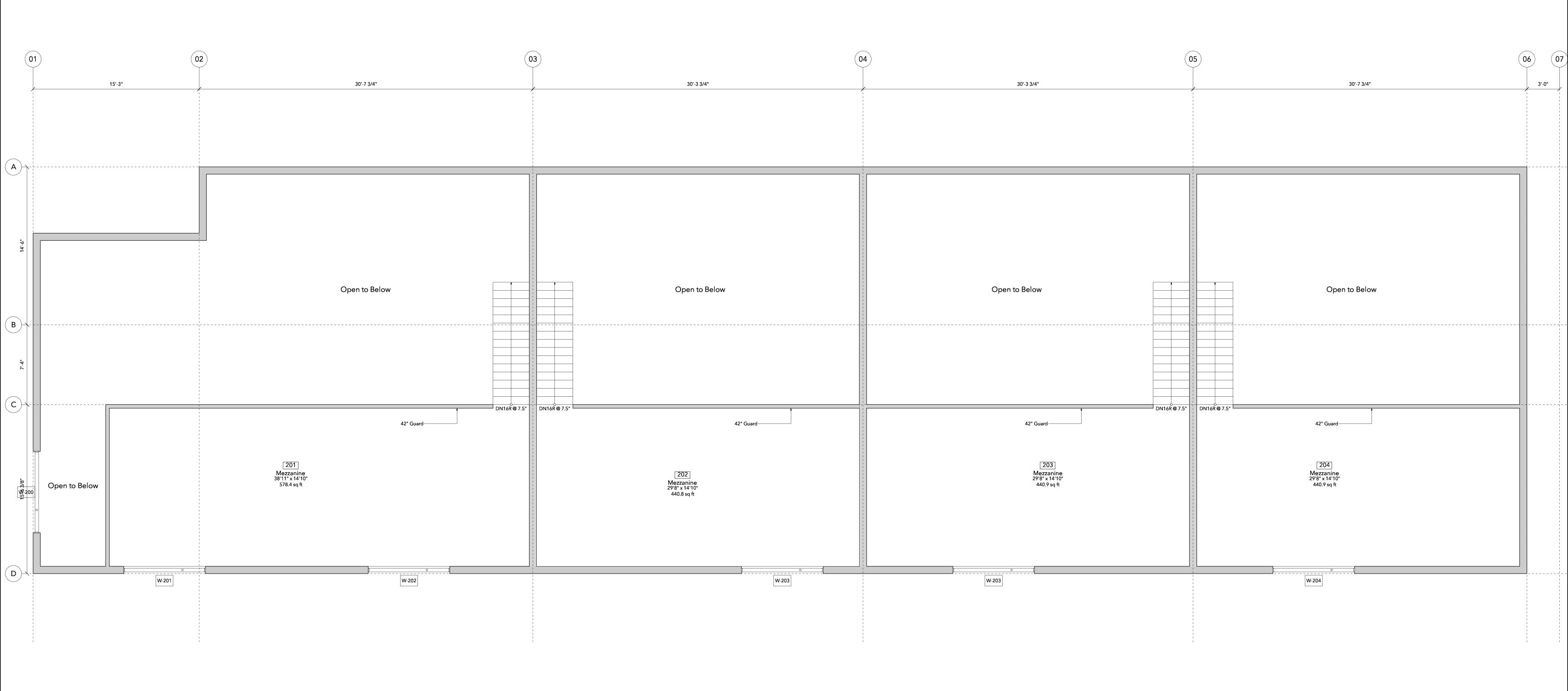
CARPENTER

1927 Carpenter
Pemberton, BC

Plan-Main

1/4"=1'





ROBERTSON

ARCHITECTURE

12-1400 Park St.

778.321.3358

Pemberton BC Canada V0N 2L1

jay@robertsonarchitecture.com

Copyright of this drawing and design is reserved by James Robertson Architect. This

drawing and all associated documents are an instrument of service by the Architect.

This drawing and the information contained therein may not be reproduced in whole

or in part without prior written permission of the architect. This drawing is not to be

used for construction until issued for that purpose by the architect. Prior to

commencement of the work the contractor shall verify all dimensions, datums, and

levels and shall bring any discrepancies between this drawing and the full contract

documents or site conditions to the attention of the architect for clarification.

ISSUE

18-2-3 Preliminary Zoning/BP Review

18-2-27 Issued for Variance Application

Proposed Setback Reduction

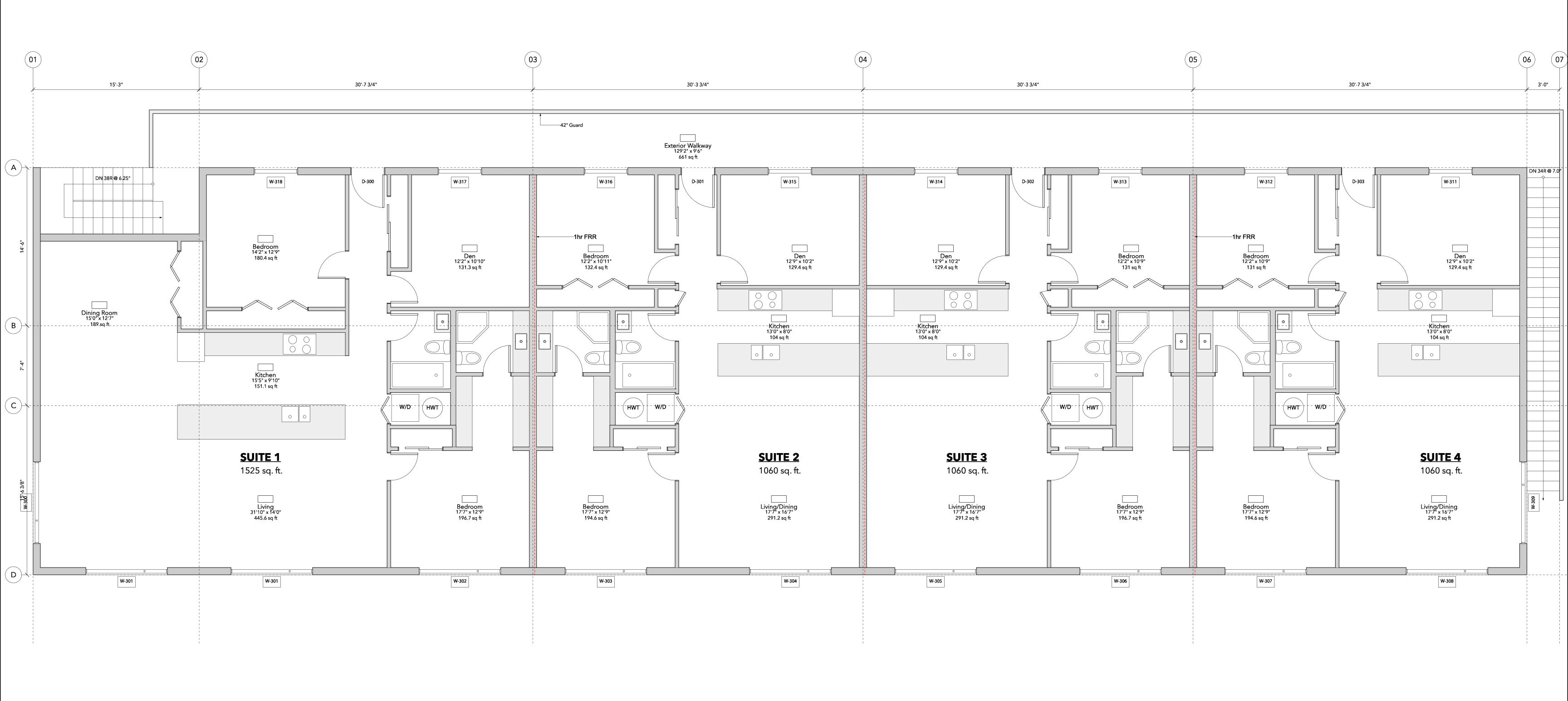
CARPENTER

Plan-Mezzanine

A 101

1927 Carpenter Pemberton, BC

1/4"=1'



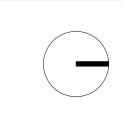
ROBERTSON ARCHITECTURE

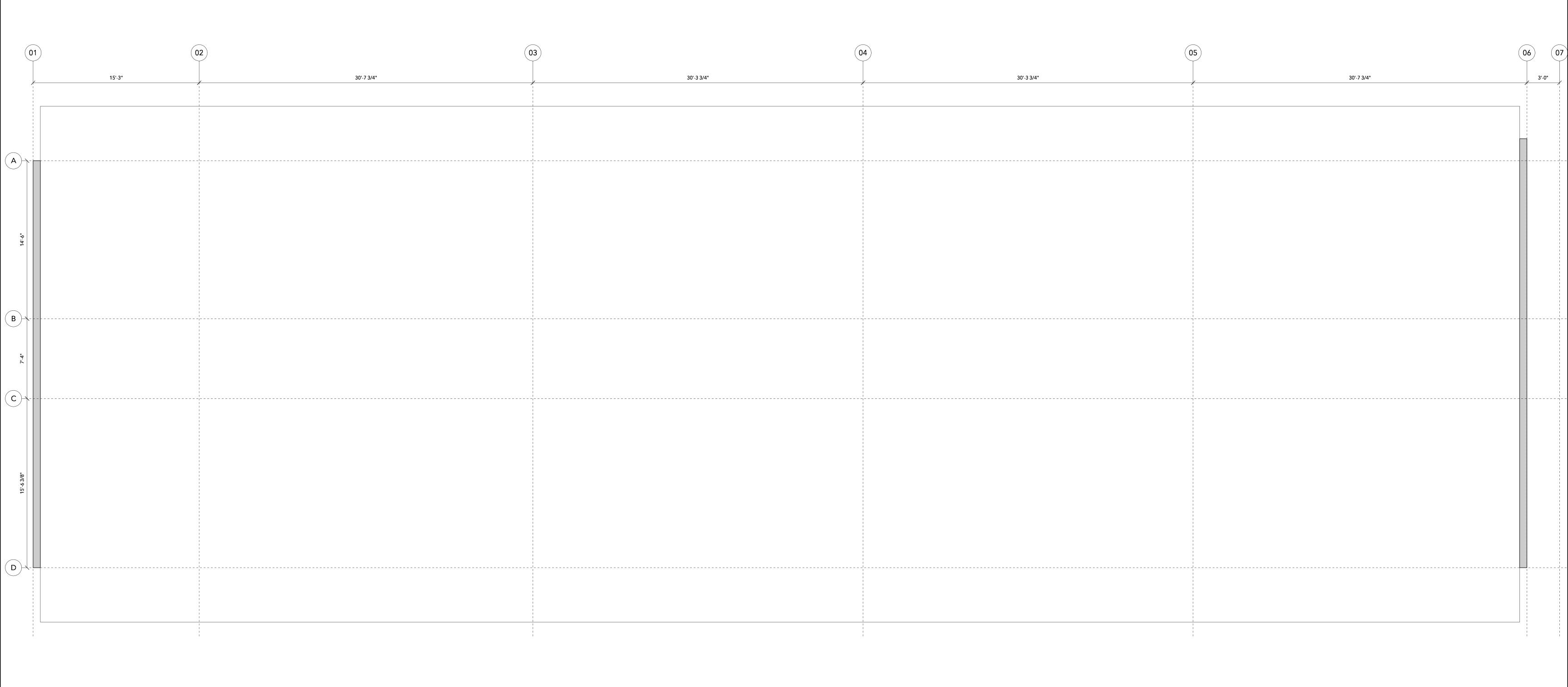
12-1400 Park St.
Pemberton BC Canada V0N 2L1
778.321.3358
jay@robertsonarchitecture.com

ISSUE	DATE	ISSUE
Α	18-2-3	Preliminary Zoning/BP Review
В	18-2-8	Proposed Setback Reduction
С	18-2-27	Issued for Variance Application

CARPENTER

1927 Carpenter Pemberton, BC **Plan-Upper** 1/4"=1'





ROBERTSON ARCHITECTURE

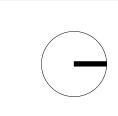
12-1400 Park St.
Pemberton BC Canada V0N 2L1
778.321.3358
jay@robertsonarchitecture.com

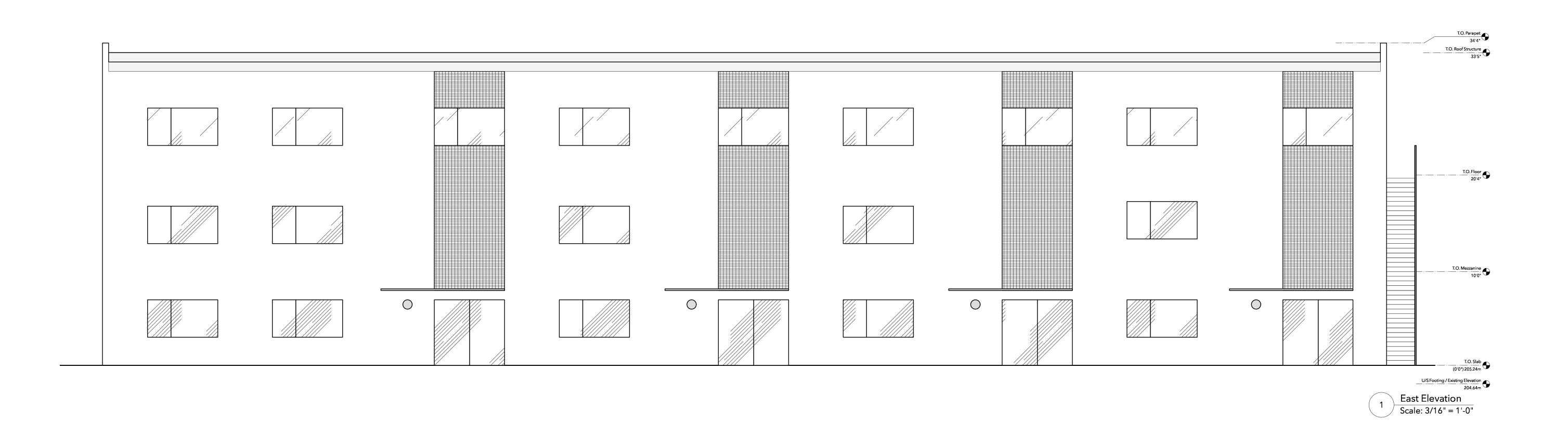
ISSUE	DATE	ISSUE
Α	18-2-3	Preliminary Zoning/BP Review
В	18-2-8	Proposed Setback Reduction
С	18-2-27	Issued for Variance Application

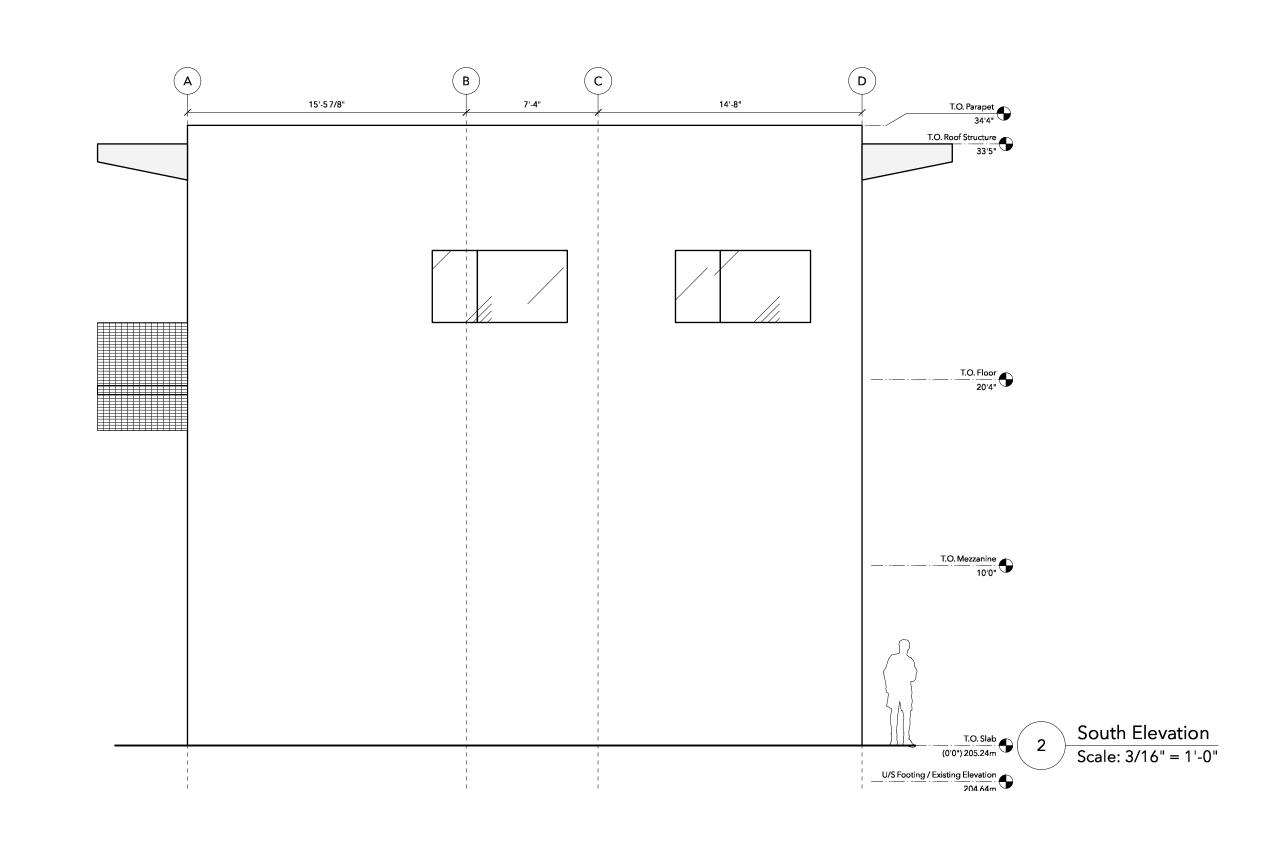
CARPENTER

1927 Carpenter

1927 Carpenter Pemberton, BC **Plan-Roof** 1/4"=1'







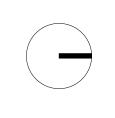
ROBERTSON ARCHITECTURE

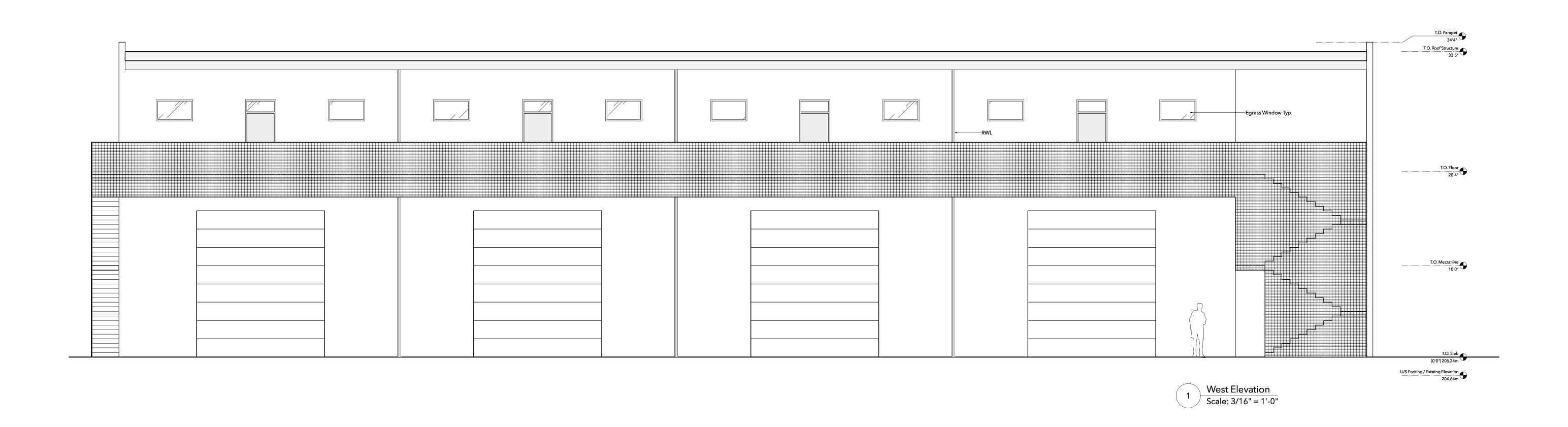
12-1400 Park St.
Pemberton BC Canada V0N 2L1
778.321.3358
jay@robertsonarchitecture.com

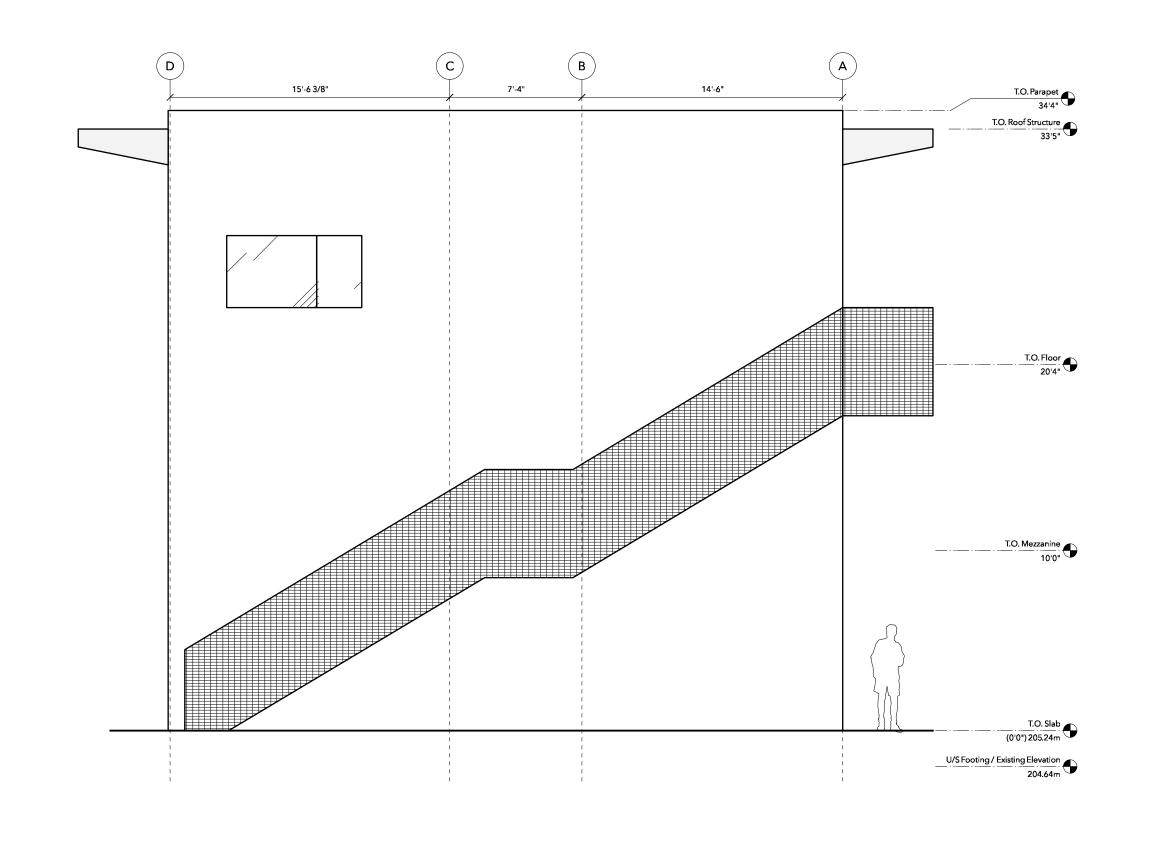
ISSUE	DATE	ISSUE
Α	18-2-3	Preliminary Zoning/BP Review
В	18-2-8	Proposed Setback Reduction
С	18-2-27	Issued for Variance Application

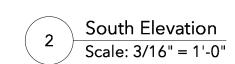
CARPENTER

1927 Carpenter Pemberton, BC **Elevations** 1/4"=1'









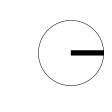
ROBERTSON ARCHITECTURE

12-1400 Park St.
Pemberton BC Canada V0N 2L1
778.321.3358
jay@robertsonarchitecture.com

ISSUE	DATE	ISSUE
Α	18-2-3	Preliminary Zoning/BP Review
В	18-2-8	Proposed Setback Reduction
С	18-2-27	Issued for Variance Application

CARPENTER

1927 Carpenter Pemberton, BC **Elevations** 1/4"=1'



APPENDIX B











MEMO BOARD OF VARIANCE

Date: April 04, 2018

From: Lisa Pedrini, Village Planner

Subject: 1765 Pinewood Drive – Setback Variance Request


Owners/

Agent: Simon-Pierre Monette

PURPOSE

This memo concerns a Board of Variance decision made on July 25, 2017 for the property located at 1765 Pinewood (Lot 48, Strata Plan KAS 1994, DL 211, LLD). Due to an error in the data provided to the Board of Variance, this decision needs to be revisited at this time. A location plan of the subject property is shown below.

LOCATION PLAN



BACKGROUND

Two (2) Board of Variance applications have been received for this proposed development.

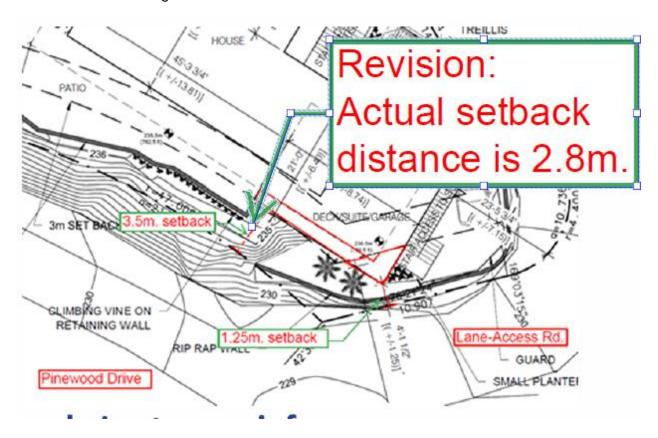
The first variance request was to decrease a portion of the rear lot line setback from 5.0 metres to 3.5 metres (a difference of 1.5m) and a portion of the exterior lot line setback from 3.0 metres to 1.25 metres, (a difference of 1.75m). The Board of Variance approved this request on July 25, 2017. (Please see the Meeting Minutes-**Appendix A**).

The second request was to allow a setback variance to the rear lot setback to accommodate a deck that would not be currently allowed. The Board of Variance approved this request at the December 14, 2017 meeting. (Please see the Meeting Minutes-**Appendix B**).

As the property owner prepares to submit their building permit application, it was noticed that a data error had occurred for the first setback variance request.

It was calculated that the variance request was to reduce the setback from 5m to 3.5m (a difference of 1.5m). However, the variance request was actually to reduce from 5m to 2.8m (a difference of 2.2m).

Please see the drawings below.



A notice regarding this revision has been mailed to all neighbouring properties.

Staff request that the Board of Variance revisit this request in light of the error, and decide whether or not to approve the slightly larger (2.2m) relaxation, as depicted on the above drawings.

ALTERNATIVE OPTIONS

The Board of Variance in their consideration of this revision for 1765 Pinewood Drive has the following options:


- (i) Approve the revision
- (ii) Approve the revision with certain conditions
- (iii) Reject the revision and request a 3.5m as originally approved.

Board of Variance 1765 Pinewood Drive – Deck Setback Variance April 4, 2018 Page 3 of 3

The decision of the majority of the membership shall be the decision of the Board. Village Staff shall, within seven (7) days of a decision, send by mail or otherwise deliver the written decision of the Board to the applicant, all persons who made representation at the hearing, and the local government Building Inspector. Village staff shall, within seven (7) days of the decision, enter that decision in the record maintained at the local government office.

Appendices:

Appendix A –Meeting-Minutes of July 25th, 2017 **Appendix B** –Meeting-Minutes of December 14, 2017



BoV MINUTES

BORD OF VARIANCE MINUTES

Minutes for the Board of Variance of the Village of Pemberton July 25, 2017 at 10:00am at 7400 Prospect Street, Pemberton, B.C.

IN ATTENDANCE:

Niki Vankerk

Drew Meredith

Al Leblanc

STAFF IN ATTENDENCE:

Lisa Pedrini, Village Planner

Suzanne Bélanger, Operations & Development

Services Coordinator

APPLICANT/PUBLIC:

0

1) CALL TO ORDER

At 10:02 the meeting was called to Order.

2) MINUTES

Moved/Seconded

THAT the minutes of the BoV meeting held March 20th, 2017 be approved as circulated.

CARRIED

3) STRATA LOT 48-SETBACKS VARIANCE REQUEST (1765 Pinewood Street)

Prior to the meeting, two Board of Variance members participated in a site visit.

The Village Planner gave an overview of the application and the challenges of building on a rocky, steep and varying topography lot.

All surrounding properties were mailed &/or emailed the details of the variance application. No correspondence was received.

RESOLUTION

Moved/Second

THAT the Board of Variance approve the request to decrease the setback at the rear from 5.0 metres to 3.5 metres and the side setback from 3.0 metres to 1.25 meters

CARRIED

4) NEW BUSINESS

The Development Services Department was advised by the Village Corporate Officer that the Board of Variance members can approve minutes by electronic means when a long period of time would lapse between meetings.

Moved/Seconded

THAT the Board of Variance support that the minutes of meetings be approved by electronic means when the attending members all respond in favor of the minutes as presented.

CARRIED

5) NEXT MEETING

TBA

6) ADJOURNMENT

Moved/Second **THAT** the Board of Variance meeting be adjourned. **CARRIED**

At 10:10 the meeting was adjourned.

This is a true and correct copy of a meeting of the BoV of the Village of Pemberton, held July 25, 2017

Mr. 12

Chair



BoV MINUTES

BORD OF VARIANCE MINUTES

Minutes for the Board of Variance of the Village of Pemberton December 14, 2017 at 10:00am at 7400 Prospect Street, Pemberton, B.C.

IN ATTENDANCE: Niki Vankerk

Drew Meredith Al Leblanc

STAFF IN ATTENDENCE: Lisa Pedrini, Senior Planner

Tim Harris, Manager of Operations & Development

Services

Suzanne Bélanger, Operations & Development

Services Coordinator

APPLICANT/PUBLIC: 0

1) CALL TO ORDER

At 10:04 the meeting was called to Order.

2) MINUTES

Moved/Seconded

THAT the minutes of the BoV meeting held July 25, 2017 be approved as circulated.

CARRIED

3) STRATA LOT 48-REAR SETBACKS VARIANCE REQUEST (1765 Pinewood Street)

The Senior Planner gave an overview of the previous application for the same lot and this new application. Many lots in the upper portion of the Plateau neighbourhood are challenged due to rocky, steep and varying topography.

The application is due to a revised design of the project, more specifically, the removal of a rear concrete wall to reduce the massing from the street view. Previously, the exterior area would have been at grade and therefore considered a landscaping feature. The exterior area without a concrete wall therefore becomes a structure and as such is now encroaching within the rear setback.

All surrounding properties were notified of the details of the variance application. No correspondence was received.

DISCUSSION

- The Board questioned the request wondering why a landowner wouldn't work within the constraints of their land. Staff agreed that this is a valid concern however; the Board of Variance is a tool in place to support construction on difficult land.
- A snow management plan was included to keep snow off the strata road right of way.
- The impact to neighbouring properties is considered minimal; no concerns were expressed by neighbouring properties.
- Overall building the deck with posts as opposed to a concrete wall for landscaping reduces the massing significantly.

RESOLUTION

Moved/Second

THAT the Board of Variance approves the request as presented to decrease the setback at the rear to allow the construction of a deck.

CARRIED

4) NEW BUSINESS

New business discussion was moved forward in the agenda due to a member having to declare a conflict of interest.

Staff reminded members that the Board of Variance minutes can be approved by electronic means as long as all members respond confirming their approval of the minutes as presented.

5) 1760 HIGHWAY 99-VARIANCE REQUEST TO VARY THE WATER/SEWER CONNECTION SERVICING REQUIREMENTS

Drew Meredith left the meeting at 10:20am declaring a conflict of interest as he's one of the registered owners of the above noted property.

The Senior Planner gave an overview of the Village subdivision bylaw which requires for all Village properties to be connected to municipal water & sewer services.

The site is zoned for agricultural use and is not in close proximity to Village servicing connections.

It is the Village's intention in the near future to clarify by bylaw amendment that servicing requirements do not apply to land zoned for agricultural use, so similar applications will not have to be seen by the Board of Variance in the future.

DISCUSSION

- Board members inquired if any future municipal services will be considered for this
 area of the Village. The property is in close proximity to Indian Reserve (I.R.) Lands
 which were promised servicing connections in the past.
- Staff mentioned that providing servicing to a handful of properties would be cost prohibitive, and would not consider it unless there was a benefit such as looping potential.
- The property owner would prefer to have municipal services; however a septic field and water well use is current practice on ALR lands.

RESOLUTION

Moved/Second

THAT the Board of Variance approves the request to vary the water/sewer municipal connection requirements contained in Bylaw 677, 2011 to allow a septic field & well water use.

CARRIED

6) NEXT MEETING

TBA

7) ADJOURNMENT

Moved/Second **THAT** the Board of Variance meeting be adjourned. **CARRIED**

At 10:30am the meeting was adjourned.

This is a true and correct copy of a meeting of the BoV of the Village of Pemberton, held December 14, 2017.

Chair			